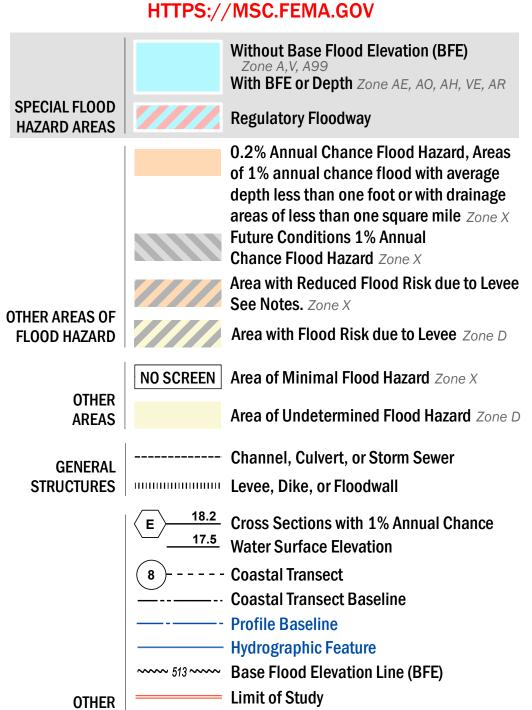


DOCUMENTATION ARE ALSO AVAILABLE IN DIGITAL FORMAT AT



Jurisdiction Boundary


FEATURES

For information and questions about this Flood Insurance Rate Map (FIRM), available products associated with this FIRM, including historic versions, the current map date for each FIRM panel, how to order products, or the National Flood Insurance Program (NFIP) in general, please call the FEMA Mapping and Insurance exchange at 1-877-FEMA-MAP (1-877-336-2627) or visit the FEMA Flood Map Service Center website at https://msc.fema.gov. Available products may include previously issued Letters of Map Change, a Flood Insurance Study Peneral and or digital versions of this map. Many of these products can be ordered as obtained Insurance Study Report, and/or digital versions of this map. Many of these products can be ordered or obtained

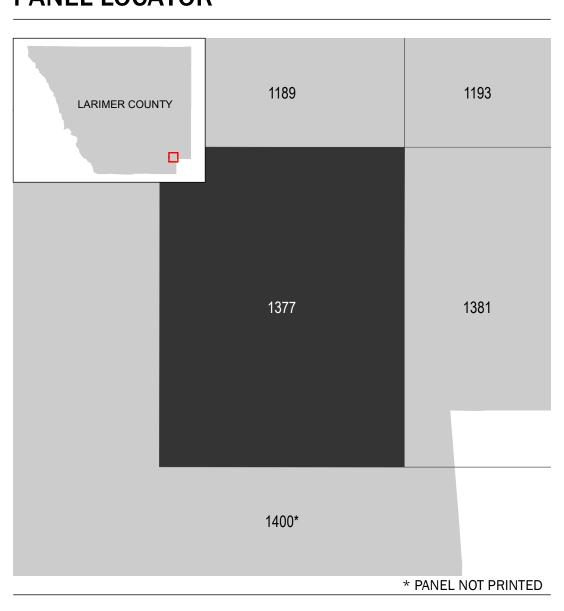
Communities annexing land on adjacent FIRM panels must obtain a current copy of the adjacent panel as well as the current FIRM Index. These may be ordered directly from the Flood Map Service Center at the number listed

For community and countywide map dates refer to the Flood Insurance Study Report for this jurisdiction. To determine if flood insurance is available in this community, contact your Insurance agent or call the National Flood Insurance Program at 1-800-638-6620.

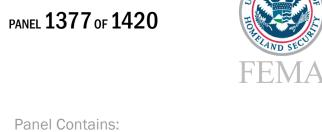
Base map information shown on this FIRM was derived from the National Flood Hazard Layer (NFHL), dated 2013 and digital data provided by Larimer County GIS Department, dated 2018.



PANEL LOCATOR



LARIMER COUNTY, COLORADO



Panel Contains: COMMUNITY NUMBER PANEL SUFFIX LARIMER COUNTY 1377 080101 BERTHOUD, TOWN OF 080296 1377 LOVELAND, CITY OF 1377 080103

> **PRELIMINARY** 1/26/2021

SZONEX

VERSION NUMBER 2.6.4.6 **MAP NUMBER** 08069C1377H

MAP REVISED